All About Maps: Adventures Await!

Finding Your Way: Cool Tool: A compass is your friend, helping you find direction with its eight points! North, south, east, and west are the big ones. London, El **Exploring the World:**

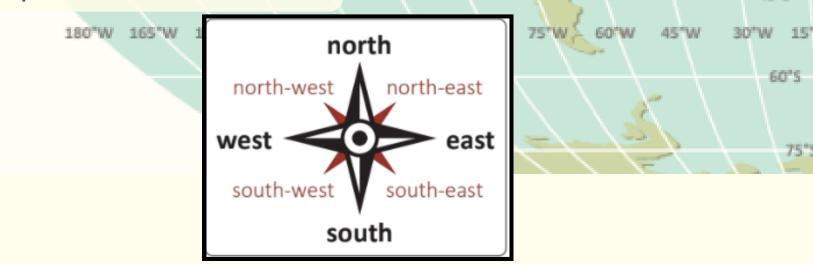
Picture Perfect:

Maps are like pictures of the world, showing the shapes and sizes of countries and continents. Landmarks Galore: Look for rivers, mountains, and even cities on a map!

The United Kingdom: Four in One

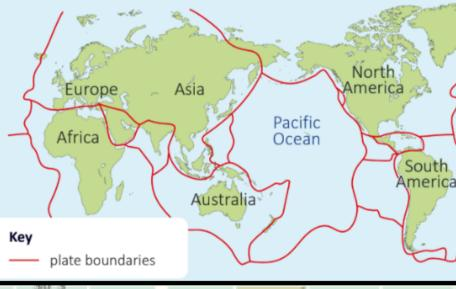
The UK is made up of four parts: England, Scotland, Wales, and Northern Ireland.

Map Magic: Grids Help: Maps use grids like squares on a page to find specific locations. Each square has a special code to crack!



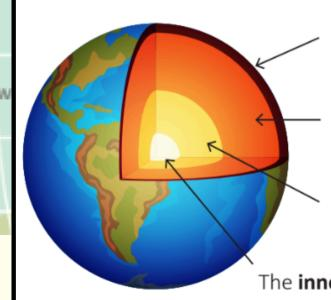
Continents on the Move!

- Earth's crust is a giant, moving puzzle!
- Pieces called plates bump, slide, and even split, creating mountains, valleys, and earthquakes! V, Russi
- Long ago, these movements broke one supercontinent • (Pangaea) into our separate continents! 30°N



45*5

75'5



OUR PLANET, OUR WORLD

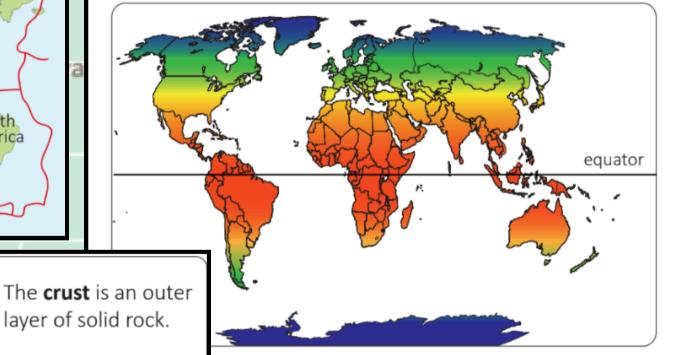
Egypt

Climate zones

There are five major climate zones on Earth. The **polar zone** is the coldest. The **temperate zone** has warm summers and cool winters. The Mediterranean zone has hot summers and mild winters.

The **desert zone** is the hottest.

The tropical zone is hot and wet all year round.



The **mantle** is a laver of solid and semi-molten rock.

The **outer core** is molten metal.

The **inner core** is solid metal.